#disrupthunger

COVID-19 Geospatial Products

Remote Assessments and GeoDashboard



francesco.stompanato@wfp.org

RAM Research, Assessments & Monitoring PROGRAMME DIVISION

THE CHALLENGE OF GLOBAL HUNGER





WFP



World Food Programme RAAM Research, Assessments & Monitoring PROGRAMME DIVISION



t











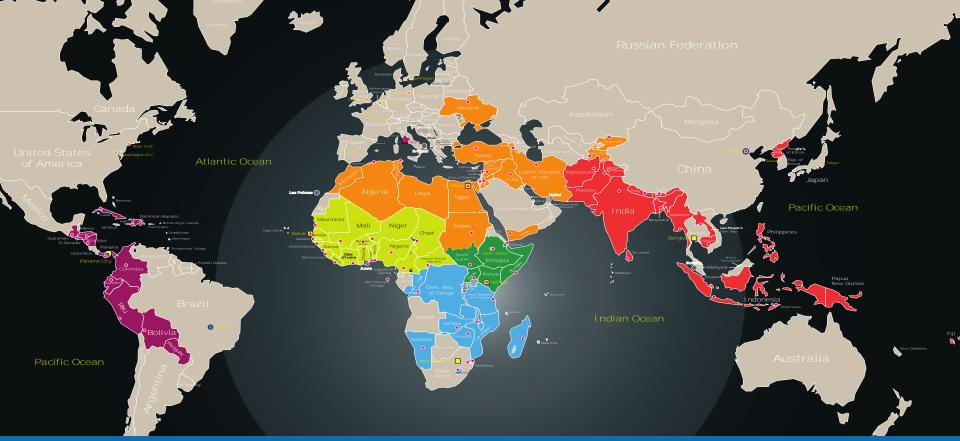
9YRS

10101010

00000000

00000

State Land

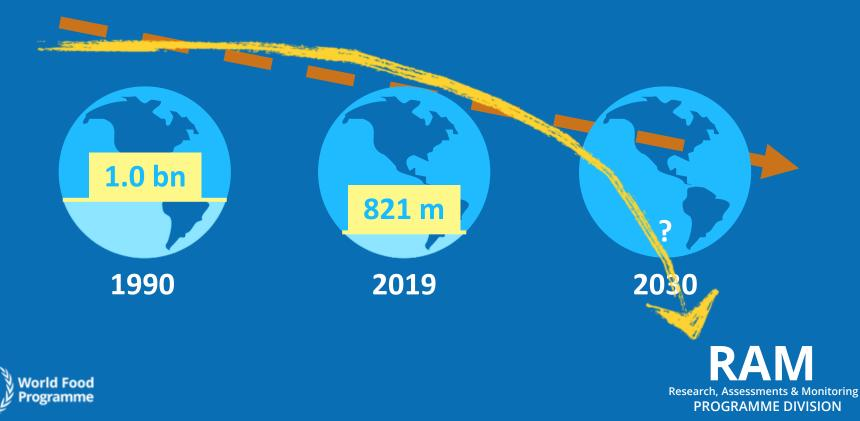





WFP is saving lives, by changing lives

RAAM Research, Assessments & Monitoring PROGRAMME DIVISION

WHAT DOES IT TAKE TO #DISRUPTHUNGER?



COVID-19 Emergency GeoDashboard



COVID-19 Information Hub



This platform aggregates and provides easy access to information, maps and resources about the coronavirus response in Latin America and the Caribbean. For any questions please contact. rbp.gis@wfp.org

RAM - Regional WFP office in Panama

Confirmed Cases in the World

932,605



Total Deaths

46,809

Source: Coronavirus COVID-19 Cases

People Recovered

193,177

Source: Coronavirus COVID-19 Cases

COVID-19 Rapid Impact Assessment in the Caribbean

MAIN OBJECTIVE: Assess the impact of COVID-19 pandemic on vulnerable poopulations

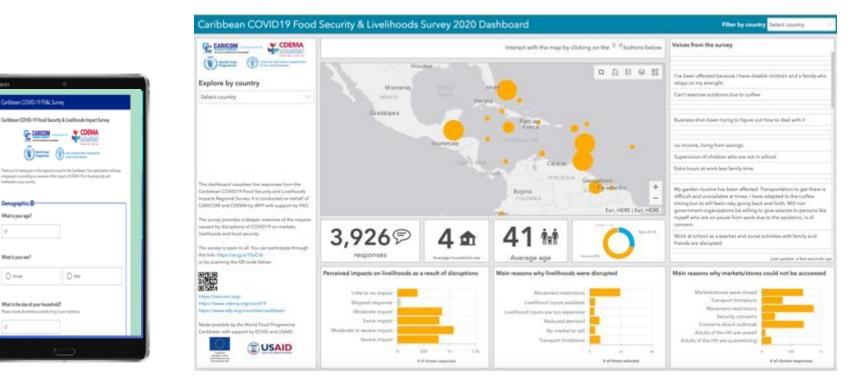
LENSES: Markets accessibility, food security, livelihoods.

MEANS: Remote assessments are the only mean during this emergency:

- **1.** Computer Assisted Telephone Interviews
- 2. WebSurveys
- 3. Remote Surveys using mobile data collection technology

COVID-19 Rapid Impact Assessment in the Caribbean

https://arcg.is/1SuCrb





francesco.stompanato@wfp.org





RAAM Research, Assessments & Monitoring PROGRAMME DIVISION